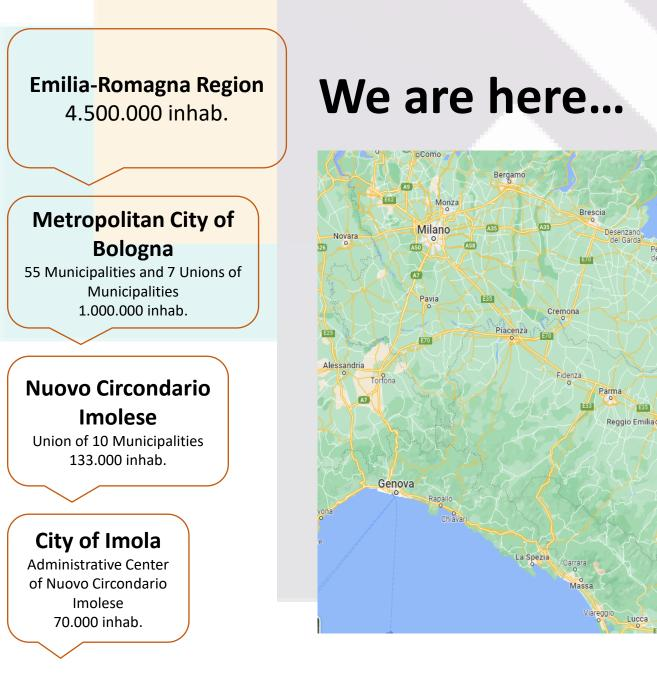


When a space becomes a place

Network for Citizens' participation in preserving and valorising EU fundamental rights through Participatory Public Art

Municipality of Imola



del Grappa

Padov

A13

Rovigo

IMOLA

Faenza

Forli

Treviso

Venezia

Chioggia

Ravenna

Cesena

Rimini

Pesaro

Fano

San Marino

(A31)

A22

Mantova

Peschiera del Garda Verona

E45

A22

Carpi o

Modena

A22

Sassuolo 1245

Pistoiao

Prato

Vicenza

(A31)

Ferrara

AI

Bologna

E70 Portogruaro

Parenzo

Rovigno


E751

E751

Pola

 ب

DATA (2020, Istat)



- ✓ 70.000 Inhabitants
- ✓ 205 Square km
- ✓ Population density: 440,7 per km2
- ✓ Foreign citizens: 7.573 (10,8%)
- ✓ Biggest foreign communities:
 - Romania: 29,6%
 - Morocco: 14,7%
 - Albania: 14,6%

POLITICAL ORGANIZATION

Mayor Marco Panieri

elected in september 2020



The Municipality Government

- 7 Assessors appointed by the Mayor:
- □ School, budget and organization
- Culture and Youth Policies
- Public Works, Old Town Center and Productive Activities
- Racetrack, Tourism and Citizens Services
- Environment, sustainable mobility, gender and participatory policies
- □ Welfare
- Urban Planning

The City Council

24 Council members, voted by the citizenship 15 majority and 9 opposition members










Civic Museums, Palazzo Tozzoni








Civic Museums, Rocca Sforzesca













Civic Museums, Educational Activities





Video | Walk

Î

HILL THE

-



THANK YOU!

Grazie!

Municipality of Imola

musei@comune.imola.bo.it